

Capturing Field Data: Esri's suite of mobile field data applications

Joseph Kerski, PhD

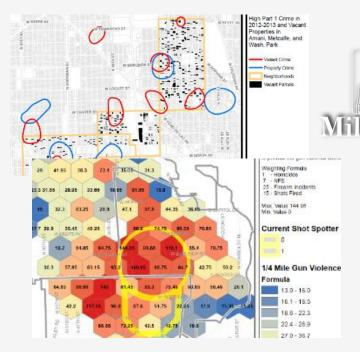
Brian Baldwin

On your cell phone, please visit the app store and download:









































Graduate School
























Esri's Education Program

Enabling, Encouraging, and Equipping

... future decision makers to think spatially and critically, solve problems, and use geotechnologies effectively to build a resilient world and become the change agents of tomorrow.

- 7,000+ universities globally
- Free licenses for all K-12 (Esri Schools)
- Education, research, and operations

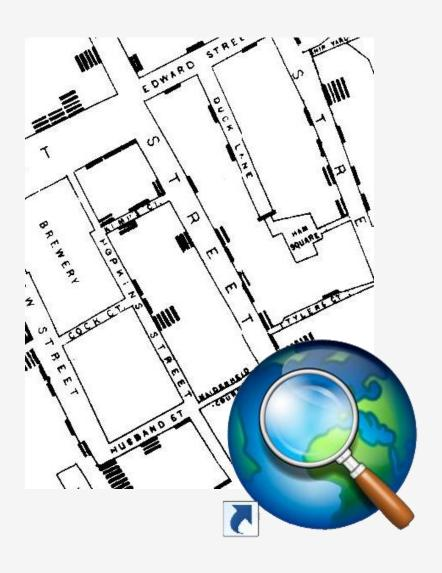


'Field Operations' - Goals for this Session

- Understand the capabilities of the 3 main Esri mobile field data collection tools.
- Be able to determine which tool is best to meet specific instructional and research goals.
- Gain confidence using these tools in the field!

Outline

- Introductions
- Why field data and collection?
- Esri's apps
- Field Trip!
- Discussion
- Resources / Wrap-up







'Field Operations' in the Classroom?

- Making GIS 'relevant'
- Develop workplace skills
- Own the entire GIS 'lifecycle'







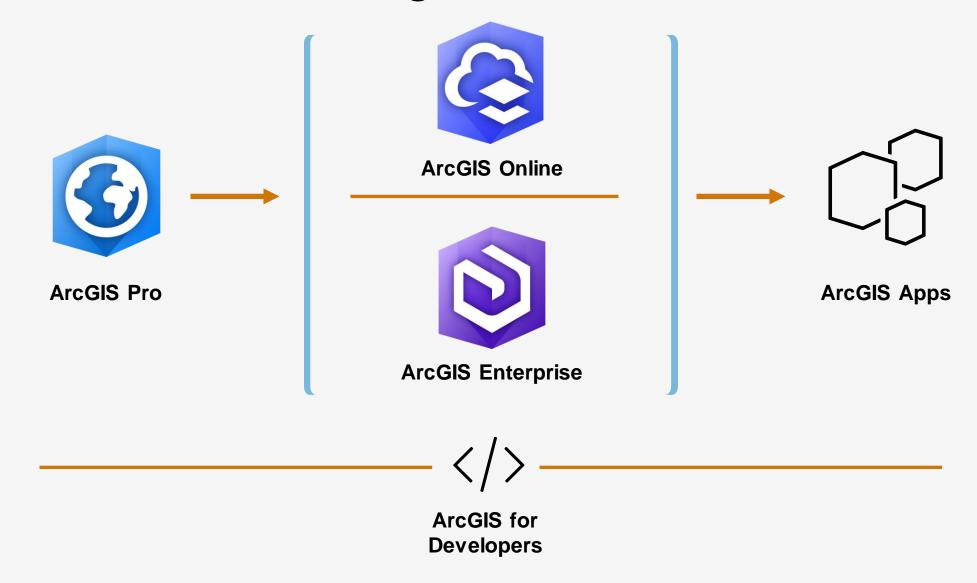


Advanced Spatial Analytics & Al



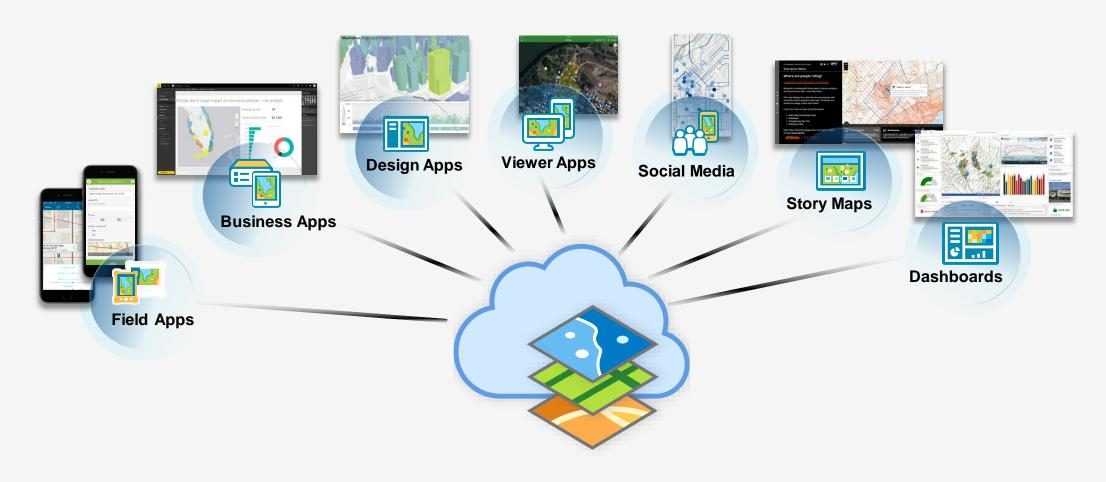
ArcGIS is used across multiple disciplines, from Architecture to Zoology

The Web GIS Paradigm



ArcGIS Apps Bring the Power of Location to Everyone

Extending the Reach of GIS



Apps by theme



Office



ArcGIS Earth



Esri CityEngine



Maps for Office



Maps for SharePoint



ArcGIS Insights



Esri Business Analyst



GeoPlanner for ArcGIS



ArcGIS Maps for Adobe Creative Cloud



ArcGIS Dashboards



Field



ArcGIS QuickCapture



Survey123 for ArcGIS



ArcGIS Field Maps



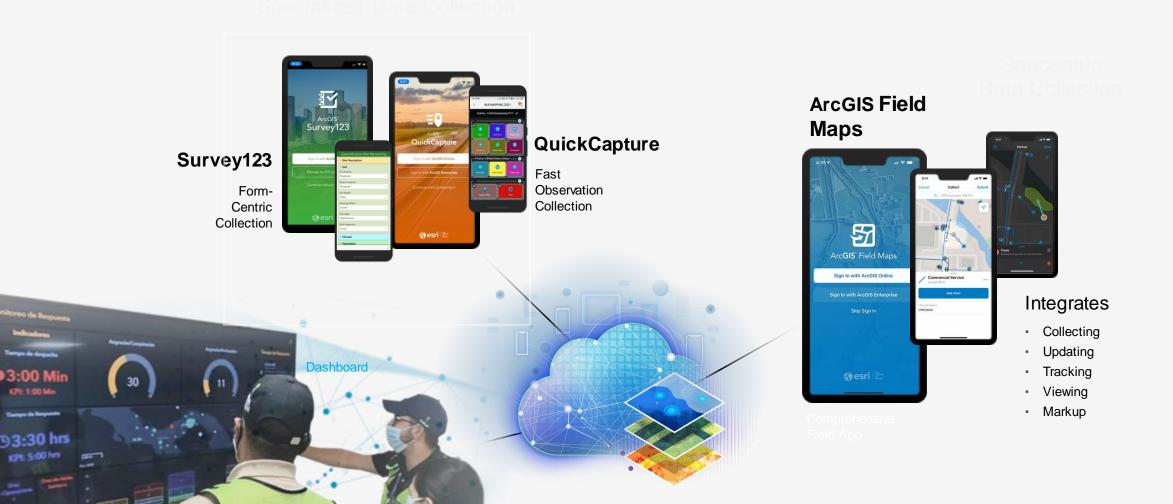
Drone2Map for ArcGIS

How can you map field-gathered data?

6 selected methods:

- 1. Create a map tour story map with geotagged photos.
- 2. Add a set of geotagged photos as "photos with locations" to ArcGIS Online.
- 3. Conduct field work with GPS receivers, Pasco or other probes, or other devices > create a file with locations > Add to ArcGIS Pro or ArcGIS Online.
- 4. Create a table with locations and attributes > output to CSV > Add to ArcGIS Online.
- 5. Use other field apps: eBird, Globe Observer, Mapillary, <u>iNaturalist</u>, fitness apps, or other apps. Export to CSV or other format > Add to ArcGIS Online.
- 6. Use ArcGIS Survey123, ArcGIS Field Maps, or ArcGIS QuickCapture to collect data that is mappable.

Field Operations & Data Collection



Comparing the 3 ArcGIS Field Data Collection Apps



ArcGIS Survey123

- Fill out a form
- Example: Interviews



ArcGIS Field Maps

- Place info on a map OR update existing info
- Example: Map your school



ArcGIS QuickCapture

- Press a single button
- Example: Trash locations

Each of the 3 apps do the following:

- Capture location
- Create points, lines and polygons
- 3. Have ability to add photographs.
- 4. Work online or offline.







Therefore...



Focus on app that best meets your need for field data and your instructional goals.

If it serves your purpose, it is the best app.



ArcGIS Field Maps

All in one map-centric mobile experience

Mobile map viewing

Streamlined data collection & editing

Relevant location focused content

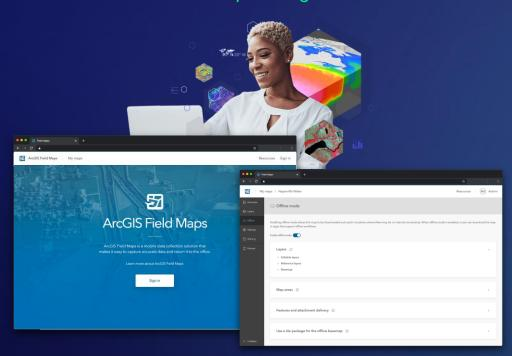
Connected and Offline



Field Maps Components

Prepare Maps for the Field

Field Maps Designer



Do Work in the Field

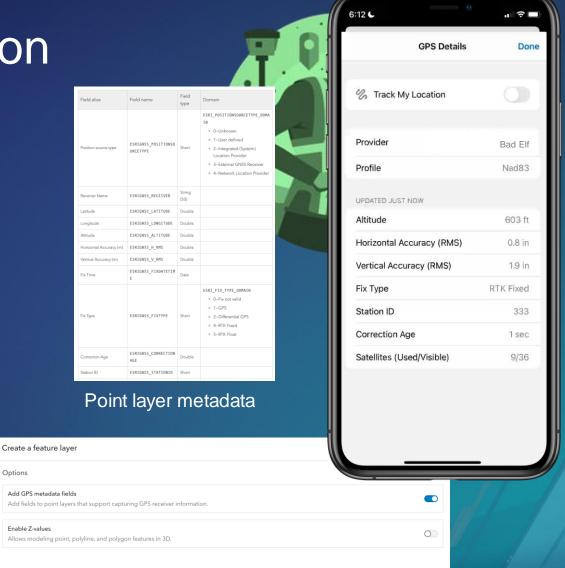
Field Maps mobile app



High-Accuracy Data Collection

GPS Metadata

- Point, Line, and Polygon support
 - · Fields hidden during collection
 - Fields not directly editable in Field Maps
- Summary statistics (Line, Polygon)
 - Average/Worst horizontal and vertical accuracy
 - Worst fixt type
 - Number of manual positions
- Adding GPS metadata fields
 - When creating new layers
 - Exiting layers
 - ArcGIS Pro
 - Python Notebook (<u>https://github.com/Esri/field-maps-scripts/</u>)



Add GPS metadata fields to all layer types

ArcGIS Survey123

Form-centric field data collection

Leverages Smart forms

Analyze results immediately

















1- Ask Questions

(Design & Publish)

Survey123 workflow



2- Get Answers

(Capture Data)

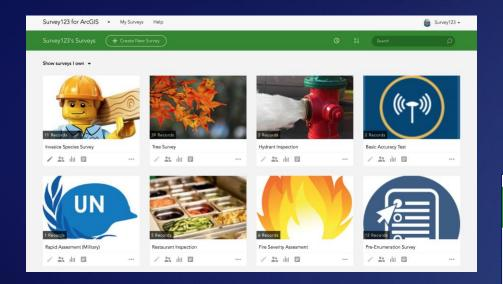




3- Make Decisions

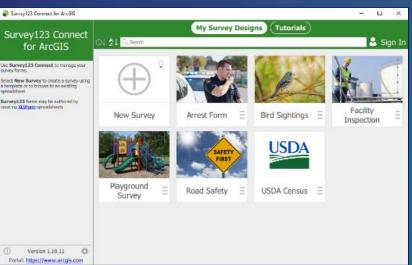
(View & Analyze)

Survey123 Components



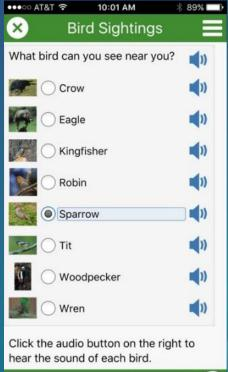
Survey123 website

- Author Simple Surveys
- Complete Simple Surveys
- Manage Access
- Analyze Results

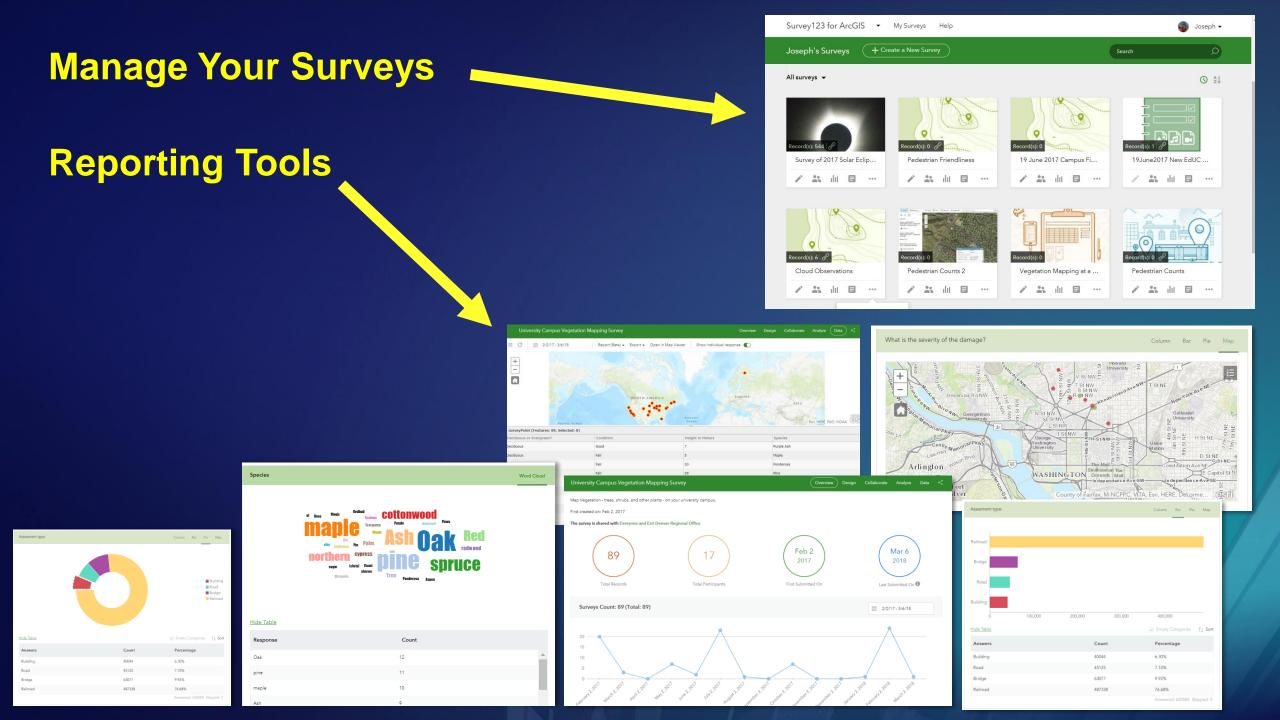


Survey123 Connect – Author Complex Surveys

Survey123 for ArcGIS – Complete Surveys







ArcGIS Survey123 Workflow



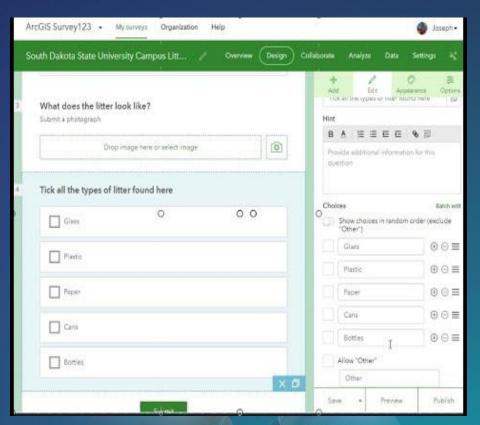
Create survey

Collect data into survey

Create maps and analyze in ArcGIS
Online or ArcGIS Pro

Create Dashboards, instant apps, story maps,

and other web mapping apps



ArcGIS QuickCapture



No training required

Simplest way to capture field observations

At-speed & rapid data collection





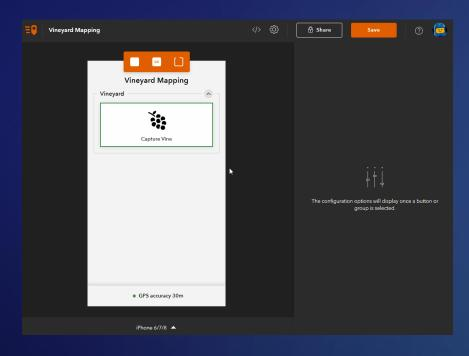






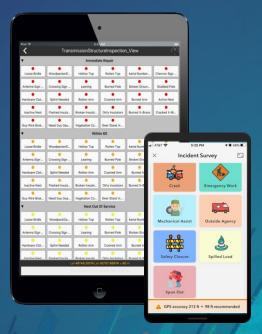
ArcGIS QuickCapture: Components

Design Project for the Field



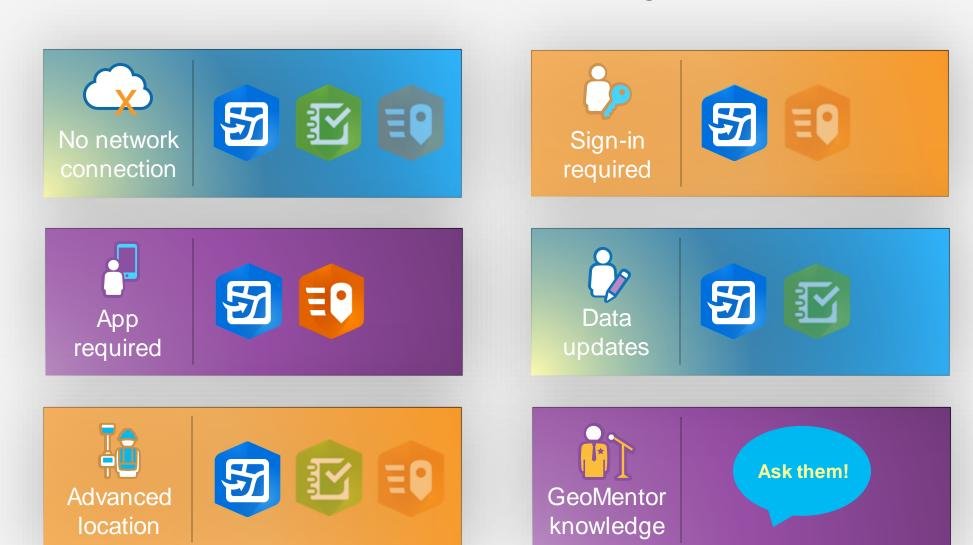
QuickCapture designer web app

Data Collection in the Field



QuickCapture mobile app

Critical Considerations for Choosing an App



Comparison of fundamentals

	Survey123	Field Maps	QuickCapture
	Our vey 120	•	αιιοκοαριαιο
Intended use	complex choices and structures	Map-focused data collection and updating (editing), including advanced location	Rapid, one-button data collection.
		capturing (such as offsets and snapping).	Tapia, one-battori data collection.
	Interviews (ideally with a question about		
1 ' '	location) Restaurant inspections and other	Creating a map of an area, such as a campus or park.	Where trash is found on campus, BioBlitz.
IATITOOTIOO AYNATIANCA	forms or ann for more complex authoring	, , ,	Create an editable feature layer (templates
			available), configure a QuickCapture
		•	project, and share the project.
Authoring worklfow	<u>Example</u>	<u>Example</u>	<u>Example Example</u>
Data Collection			
Anonymous data collection?	Yes	No (map shared with specific user)	Limited (supported with ArcGIS Hub
			Premium, else project must be shared with
			specific user)
Edit (update) existing data	Yes (if form configured for it)	Yes	No
App required for collection	No	Yes	Yes
Capture user-entered information	Yes	Yes	Limited
Capture multiple features simultaneously	No	No	Yes
Capture a line as you walk or drive along it	No	Yes	Yes
Capture into multiple layers in a single	No	Yes	Yes
form/map/project	INO	ites	ies
Offline			
Offline support	Yes	Yes	Yes
	Yes	Yes	Voc
·	Supported for geographic areas you as the map author define.	Supported for geographic areas defined by	Yes Supported by adding a map package (TPK, VTPK, or MMPK) to your project.
		the map author or defined in the app by the	
		data collector.	
Offline workflow	Offline workflow	Overview video and Implementation Guide	Blog on configuring the map
After collection			
Viewing the data	Has integrated analytics and reports.	Use Map Viewer or other apps.	Use Map Viewer or other apps.



Field Maps

Catch Basin Inspections

- Edit existing features
- Add new features
- Add photos (catch basins)



ArcGIS Survey123

Trees

- Species
- Height
- Health
- Location
- Photo



QuickCapture

Sidewalk Conditions

- Inspector (initials)
- Condition (collect photo)
- Comments



App Setup for Each Group

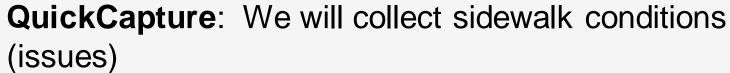
Field Maps: We will update and collect: storm drains!

- Credentials: student.edsummit# / esri2023ed
- Web Map: Catch Basin Inspections

Survey123: We will collect trees: Type,

height, health. On phone, open

survey: https://arcg.is/1Cij5i or QR code at right:




- Credentials: student. edsummit# / esri2023ed
- Project:
 - Honolulu Sidewalks





Let's go into the field!









Back from the field!

What were your reactions?

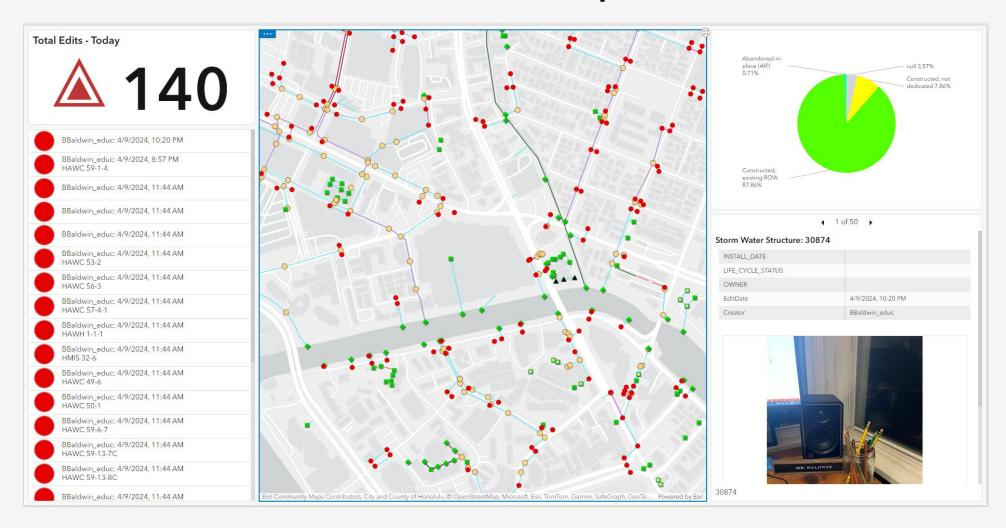








Back from the field: Field Maps

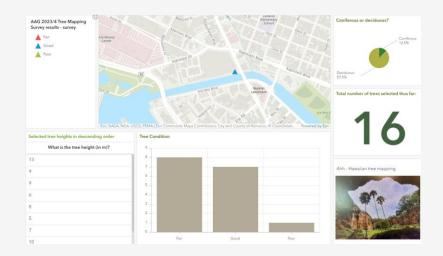


https://arcgis.com/apps/dashboards/82455b8704454e0da5d095df6019df88

Back from the field: Survey123

Survey:

https://arcg.is/1Cij5i



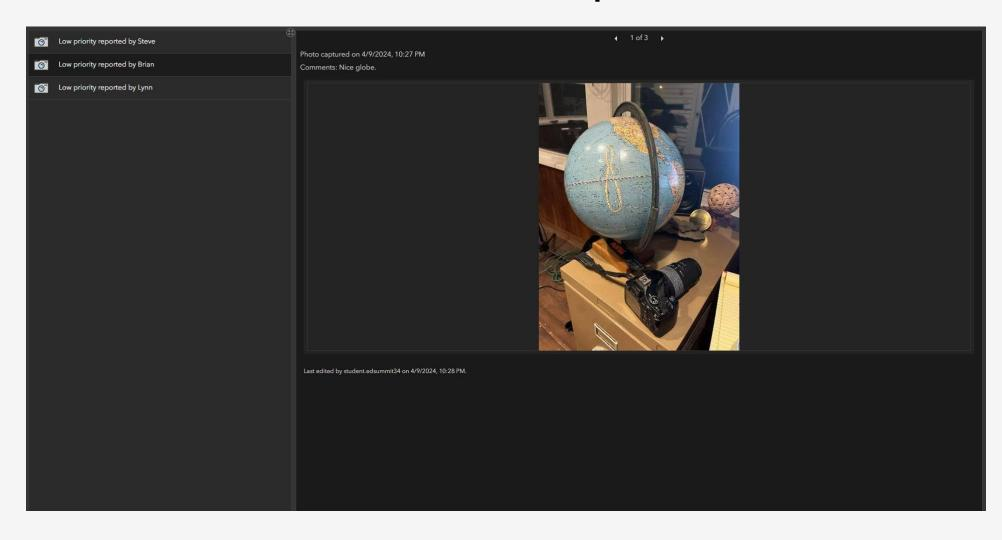
Map:

https://www.arcgis.com/apps/mapviewer/index.html?webmap=f98c15be968c45b2b8ed80a1390f09aa

Dashboard:

https://www.arcgis.com/apps/dashboards/ca1f02c193fc4bf59b5ef 5a90872cdcd

Back from the field: QuickCapture



Not only is it important to ask questions and find the answers, as a scientist I feel obligated to communicate with the world what we were learning.

- Stephen Hawking

Analyze

Communicate



Analyze

--spatial analysis tools in ArcGIS Online

--spatial analysis tools in ArcGIS Pro

Communicate

- --Instant Apps
- --StoryMaps
- -- Dashboards
- --Embed maps in videos
- --Articles/chapters/blog essays



Keep learning!

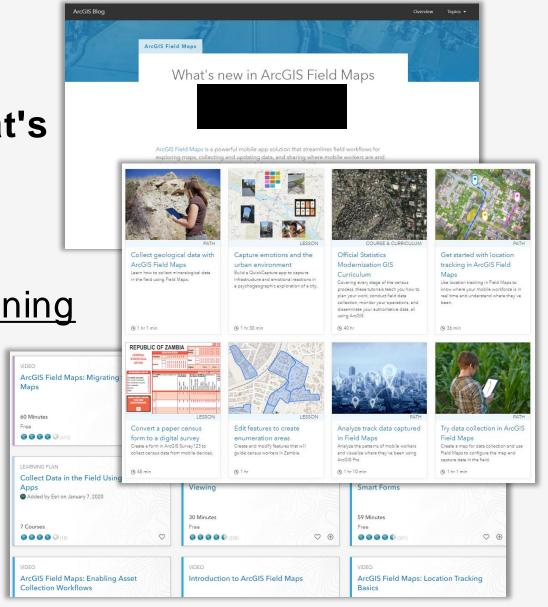
Keep in touch with periodic "What's New" in each of the tools.

Lessons and

Tutorials: https://www.esri.com/training

Story Map:

https://esriurl.com/appsinschools




Keep learning!

A Higher Ed Chat recording on this topic: https://mediaspace.esri.com/media/t/1_x372uids

Esri Canada's de-mystifying field apps essay:

https://resources.esri.ca/gettingtechnical/demystifying-arcgis-fielddata-collection-apps





Joseph Kerski

jkerski@esri.com



Brian Baldwin

bbaldwin@esri.com



in baldwinbrian



Mahalo nui loa!

Any Questions?